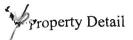
Glenn Research Center Plum Brook Station

B3 TEST STAND

| Update | Voucher | Inventory | In & Out Grant | Occupancy |
|--------|---------|-----------|----------------|-----------|
| | | | | |


| NASA Interest OWNED | | Status Abandoned | | |
|---|---------------------------------------|--|--|--|
| PROPERTY NO 3311 | PROPERTY NAME B3 TEST STAND | STRUCTURE Buildings | construction Permanent | |
| INSTALLATION NAME Plum Brook Station | | | SITE LOCATION CODE 82 | |
| сіту/тоwn Sandusky | | | CITY/TOWN CODE 7290 | |
| COUNTY/COUNTRY NA | | | COUNTY/COUNTRY CODE 043 | |
| STATE/CONTINENT OH | | | STATE/CONTINENT CODE 39 | |
| CARD DATE Jun 30, 1965 | 1730.0100 Buil | dings | | |
| NASA CLASSIFICATION 310-22 Propulsion Buildings | S | GSA USAGE CODE 35-74 Laboratorie | s | |
| LAND AREA TYPE NA | | | | |
| UTILIZATION LEVEL Utilized | | | | |
| HISTORICAL STATUS AS OF National Histoical 10/03 Landmark | DATE 8/1985 | MISSION DEPENDENCY Not Mission Dependent | | |
| PROPOSED STATUS CHANGE YE Demolished 2012 | Large tow | | d in 40 years and is a safety 08 CoF PPBES for FY11 | |
| sustainability Not yet evaluated | · · · · · · · · · · · · · · · · · · · | | | |
| DESCRIPTION X | | | | |
| Inventory Dates: | - | | | |
| NASA | 06/12/1985 | | | |
| NASA | 06/15/1982 | | | |
| DOCUMENT NO 18. OUT PBS - (old SAA3- 246) | IN/OUT GRANT Out-Grant | TYPE OF INSTRUMENT Agreement | PARTY OF INSTRUMENT Federal Bureau of Investigation | |
| EFFECTIVE DATE 01/02/2004 | | EXPIRATION DATE 09/30/2008 | | |
| TERM Annually | RENEWAL 1 | RENT PER TERM \$0 | PROPERTY SIZE AFFECTED O Square Feet | |
| DESCRIPTION Bldg. 9215 and use of Rooms | 236 and 237 & 2 | 38 in Building 7141 fo | or office use | |
| Valuations . | | | | |
| Book Cost As Of 2009 \$297,550 | | Original Capacity 10,968 Square | Original Size 10,968 SF | |



| | Feet | |
|---|-------------------------------------|---------------------------|
| CRV As Of 2009, 20 Citles Average 11,972,650 | Current Capacity 13,692 Square Feet | Current Size 13,692 SF |
| FY 2009 Operating Cost | FY 2009 Maintenance C 0 | ost |
| FY 2008 Deferred Maintenance 14,680,687 | FY 2008 FCI 1.0 | FY 2008 CI -22.62% |

| Transaction | Fransaction Activity(ies): | | | | | | | |
|---------------|----------------------------|---------------------|------------|-----------------------|-------------|--|--|--|
| Voucher# | Voucher Date | Transaction Date | Cost | Capacity | Description | | | |
| 1964-001 | 12/31/1964 | 12/31/1964 | 1,878,498 | 10,968.00 Square Feet | (c) | | | |
| 1966-001 | 12/31/1966 | 12/31/1966 | 37,080 | 0.00 Square Feet | | | | |
| 1967-001 | 12/31/1967 | 12/31/1967 | 99,063 | 0.00 Square Feet | | | | |
| 1968-001 | 12/31/1968 | 12/31/1968 | 126,335 | 0.00 Square Feet | | | | |
| 1969-001 | 01/01/1969 | 01/01/1969 | | 2,724.00 Square Feet | XXXX | | | |
| 1969-001 | 12/31/1969 | 12/31/1969 | 158,530 | 0.00 Square Feet | | | | |
| 1971-001 | 12/31/1971 | 12/31/1971 | 1,985 | 0.00 Square Feet | | | | |
| 1972-001 | 12/31/1972 | 12/31/1972 | 1,363 | 0.00 Square Feet | | | | |
| <u>73-7PB</u> | 06/30/1973 | 06/30/1973 | 7,233 | | XXXX | | | |
| 79-12 | 03/31/1979 | 03/31/1979 | -2,012,537 | | XXXX | | | |

Facility Photo:



Glenn Research Center Plum Brook Station

B1 TEST STAND

| Update | Voucher | Inventory | In & Out Grant | Occupancy |
|--------|---------|-----------|----------------|--|
| | | | | The second secon |

| NASA Interest OWNED | | | | Status Abandoned | | |
|---|--|---|--|--|---|--|
| PROPERTY NO | | ROPERTY NAME 1 TEST STAN | D | STRUCTURE Buildings | construction Permanent | |
| INSTALLATION N | | | | | SITE LOCATION CODE 82 | |
| сіту/тоwм Sandusky | | | | | CITY/TOWN CODE 7290 | |
| COUNTY/COUNT NA | TRY | | | | COUNTY/COUNTRY CODE 043 | |
| STATE/CONTINENT OH | | | | | STATE/CONTINENT CODE 39 | |
| CARD DATE Jun 30, 196 | | T30.0100 Build | dings | | | |
| NASA CLASSIFIC 310-22 Prop | | ildings | | GSA USAGE CODE 35-74 Laboratories | | |
| LAND AREA TYP NA | PE | | | | | |
| UTILIZATION LEV Utilized | VEL | | | | | |
| HISTORICAL STATUS AS OF DATE Evaluated, Not 10/01/2005 Historic | | | MISSION DEPENDENCY Not Mission Dependent | | | |
| | NOL | 10/01/2003 | | • | | |
| | ATUS CH | ANGE YEAR RE | | • | 40 years and is a safety oF PPBES for 2011 | |
| PROPOSED STA | ATUS CHA d 20 | ANGE YEAR RE | arge tower | has not been used in | | |
| PROPOSED STA Demolished | ATUS CHA d 20 | ANGE YEAR RE | arge tower | has not been used in | | |
| PROPOSED STA Demolished SUSTAINABILITY Not yet eval DESCRIPTION | ATUS CH. d 20 Y luated | ANGE YEAR RE | arge tower | has not been used in | | |
| PROPOSED STA Demolished SUSTAINABILITY Not yet eval DESCRIPTION | ATUS CHA d 20 y luated ates: | ANGE YEAR RE | arge tower | has not been used in | | |
| PROPOSED STA Demolished SUSTAINABILITY Not yet eval DESCRIPTION X | ATUS CHADON CHAD | ANGE YEAR RE 12 La ha | arge tower | has not been used in | | |
| PROPOSED STA Demolished SUSTAINABILITY Not yet eval DESCRIPTION X Inventory Da NASA | ATUS CHADON CHAD | ANGE YEAR RE 12 La ha | arge tower azard. Dem | has not been used in o identified in 2008 C | | |
| PROPOSED STA Demolished SUSTAINABILITY Not yet eval DESCRIPTION X Inventory Da | ATUS CHA d 20 Y luated ates: | ANGE YEAR RE 12 La ha | arge tower azard. Dem | has not been used in | | |
| PROPOSED STA Demolished SUSTAINABILITY Not yet eval DESCRIPTION X Inventory D. NASA NASA Valuations Book Cost As Of | ates: | ANGE YEAR RE 12 La ha 6/12/1985 6/15/1982 | arge tower | has not been used in o identified in 2008 C | OF PPBES for 2011 | |
| PROPOSED STA Demolished SUSTAINABILITY Not yet eval DESCRIPTION X Inventory D NASA NASA Valuations Book Cost As Of \$169,256 CRV As Of 2009, | ATUS CHAD 20 Y Luated 2009 20 Cities Aver | ANGE YEAR RE 12 La ha 6/12/1985 6/15/1982 | arge tower | has not been used in o identified in 2008 C Original Capacity 3,035 Square Feet Current Capacity | Original Size 3,035 SF Current Size | |
| PROPOSED STA Demolished SUSTAINABILITY Not yet eval DESCRIPTION X Inventory D NASA NASA Valuations Book Cost As Of \$169,256 CRV As Of 2009, 12,183,727 FY 2009 Operatin 0 | ATUS CHA d 20 Y luated ates: 0 7 2009 20 Cities Aver- ng Cost | ANGE YEAR RE 12 La ha 6/12/1985 6/15/1982 | arge tower | has not been used in o identified in 2008 C Original Capacity 3,035 Square Feet Current Capacity 7,729 Square Feet FY 2009 Maintenance Cost | Original Size 3,035 SF Current Size | |
| PROPOSED STA Demolished SUSTAINABILITY Not yet eval DESCRIPTION X Inventory D: NASA NASA Valuations Book Cost As Of \$169,256 CRV As Of 2009, 12,183,727 FY 2009 Operatin | ATUS CHA d 20 Y luated ates: 0 2009 20 Cities Averang Cost | ANGE YEAR RE 12 La ha 6/12/1985 6/15/1982 | arge tower | has not been used in o identified in 2008 C Original Capacity 3,035 Square Feet Current Capacity 7,729 Square Feet FY 2009 Maintenance Cost 0 FY 2008 FCI | Original Size 3,035 SF Current Size 7,729 SF | |

| 1961-001 | 12/31/1961 | 12/31/1961 | 1,752,755 | 3,035.00 Square Feet | |
|----------|------------|------------|------------|----------------------|-------------|
| 1965-001 | 12/31/1965 | 12/31/1965 | 662,422 | 0.00 Square Feet | |
| 1966-001 | 12/31/1966 | 12/31/1966 | 9,004 | 0.00 Square Feet | |
| 68-X | 01/01/1968 | 01/01/1968 | -382,245 | | XX |
| 69-X | 01/01/1969 | 01/01/1969 | 1,061 | 4,694.00 Square Feet | XX |
| 79-20 | 03/22/1979 | 03/22/1979 | -1,873,741 | | DEVALUATION |

Facility Photo:



Main

Sign Off


Glenn Research Center Plum Brook Station

B2 TEST BUILDING

| Update | Voucher | Inventory | In & Out Grant | Occupancy |
|--------|---------|-----------|----------------|-----------|

| NASA Interest OWNED | | | | Status Active/Heritage | | |
|--|--|--------------------------------|------------|---|----------------------------|--|
| PROPERTY NO | The second | PERTY NAME | | STRUCTURE Buildings | construction Permanent | |
| INSTALLATION I | | | | | SITE LOCATION CODE 82 | |
| city/town Sandusky | | | | | CITY/TOWN CODE 7290 | |
| COUNTY/COUNT | RY | | | | COUNTY/COUNTRY CODE 043 | |
| STATE/CONTINE | ENT | | | | STATE/CONTINENT CODE 39 | |
| CARD DATE Jun 30, 196 | | GER ACCOUNT 30.0100 Buildin | ıgs | | | |
| NASA CLASSIFIC 310-22 Prop | | ildings | | GSA USAGE CODE 35-74 Laboratories | | |
| LAND AREA TYP | PΕ | | | | | |
| UTILIZATION LE Utilized | VEL | | | | | |
| HISTORICAL STATUS AS OF DATE National Historical Landmark AS OF DATE 10/03/1985 | | | | MISSION DEPENDENCY Mission Critical | | |
| sustainabilit | State of the state | | | | <u> </u> | |
| Inventory D | ates: | | | | 42 | |
| NASA | 06. | /12/1985 | | • | | |
| NASA | 06 | /15/1982 | | | | |
| Valuations | | | | | | |
| Book Cost As Of \$12,748,028 | | | | Original Capacity 24,897 Square Feet | Original Size 24,897 SF | |
| CRV As Of 2009, 91,963,356 | 20 Cities Aver | age | | Current Capacity 34,018 Square Feet | Current Size 34,018 SF | |
| FY 2009 Operatio | ng Cost | | | FY 2009 Maintenance Cost 0 | | |
| FY 2008 Deferred Maintenance 1,858,111 | | | | FY 2008 FCI 4.0 | FY 2008 CI 97.98% | |
| Transactio | n Activity(i | es): | | | | |
| Voucher# | Voucher Dat | Transaction Date | Cost | Capacity | Description | |
| 1964-001 | 12/31/196 | 12/31/1964 | 10,706,419 | 24,897.00 Square Feet | | |
| <u>1969-001</u> | 12/31/196 | 39 12/31/1969 | 195,253 | 0.00 Square Feet | | |
| | 40/04/40 | 0 12/31/1970 | 152,855 | 0.00 Square Feet | | |
| 1970-001 | 12/31/197 | 0 12/31/19/0 | 102,000 | 0.00 Oquale i eet | | |

| <u>1972-001</u> | 12/31/1972 | 12/31/1972 | 499,229 | 0.00 Square Feet | |
|-----------------|------------|------------|---------|----------------------|----------------------|
| 1973-001 | 12/31/1973 | 12/31/1973 | 1,963 | 0.00 Square Feet | |
| 1996-001 | 01/01/1996 | 01/01/1996 | 1 100 | 9,121.00 Square Feet | |
| 00-13 | 09/12/2000 | 09/12/2000 | 72,000 | | water treatment work |



Main

Sign Off

Equivalent to NASA Forms 844, 845, 846 & 847